Clongriffin Verified Montages




View location map 1




View location map v2




View location map 3




reference information	
location	View 1 Existing
date	08-08-2018
field of view	54.4°
35mm equivalent	35mm
distance to site	221m



reference information	
location	View 1 Proposed
date	08-08-2018
field of view	54.4°
35mm equivalent	35mm
distance to site	221m



reference information	
location	View 2 Existing
date	08-08-2018
field of view	96.7°
35mm equivalent	16mm
distance to site	




reference information	
location	View 2 Proposed
date	08-08-2018
field of view	96.7°
35mm equivalent	16mm
distance to site	




reference information	
location	View 3 Existing
date	08-08-2018
field of view	96.7°
35mm equivalent	16mm
distance to site	215m




reference information	
location	View 3 Proposed
date	08-08-2018
field of view	96.7°
35mm equivalent	16mm
distance to site	215m




reference information	
location	View 4 Existing
date	08-08-2018
field of view	96.7°
35mm equivalent	16mm
distance to site	211m



reference information	
location	View 4 Proposed
date	08-08-2018
field of view	96.7°
35mm equivalent	16mm
distance to site	211m



reference information	
location	View 5 Existing
date	08-08-2018
field of view	73.7°
35mm equivalent	24mm
distance to site	187m



reference information	
location	View 5 Proposed
date	08-08-2018
field of view	73.7°
35mm equivalent	24mm
distance to site	187m



reference information	
location	View 6 Existing
date	08-08-2018
field of view	76.1°
35mm equivalent	23mm
distance to site	152m



reference information	
location	View 6 Proposed
date	08-08-2018
field of view	76.1°
35mm equivalent	23mm
distance to site	152m



reference information	
location	View 7 Existing
date	08-08-2018
field of view	96.7°
35mm equivalent	16mm
distance to site	349m



reference information	
location	View 7 Proposed
date	08-08-2018
field of view	96.7°
35mm equivalent	16mm
distance to site	349m




reference information	
location	View 8 Existing
date	15-11-2018
field of view	76°
35mm equivalent	23mm
distance to site	510m



reference information	
location	View 8 Proposed
date	15-11-2018
field of view	76°
35mm equivalent	23mm
distance to site	510m



reference information	
location	View 9 Existing
date	08-08-2018
field of view	81.2°
35mm equivalent	21mm
distance to site	383m



reference information	
location	View 9 Proposed
date	08-08-2018
field of view	81.2°
35mm equivalent	21mm
distance to site	383m



reference information	
location	View 10 Existing
date	08-08-2018
field of view	96.7°
35mm equivalent	16mm
distance to site	525m



reference information	
location	View 10 Proposed
date	08-08-2018
field of view	96.7°
35mm equivalent	16mm
distance to site	525m



reference information	
location	View 11 Existing
date	08-08-2018
field of view	71.5°
35mm equivalent	25mm
distance to site	581m



reference information	
location	View 11 Proposed
date	08-08-2018
field of view	71.5°
35mm equivalent	25mm
distance to site	581m



reference information	
location	View 12 Existing
date	08-08-2018
field of view	76.1°
35mm equivalent	23mm
distance to site	493m




reference information	
location	View 12 Proposed
date	08-08-2018
field of view	76.1°
35mm equivalent	23mm
distance to site	493m




reference information	
location	View 13 Existing
date	08-08-2018
field of view	71.5°
35mm equivalent	25mm
distance to site	667m



reference information	
location	View 13 Proposed
date	08-08-2018
field of view	71.5°
35mm equivalent	25mm
distance to site	667m



reference information	
location	View 14 Existing
date	15-11-2018
field of view	69.7°
35mm equivalent	27mm
distance to site	1903m



reference information	
location	View 14 Proposed
date	15-11-2018
field of view	69.7°
35mm equivalent	27mm
distance to site	1903m



reference information	
location	View 15 Existing
date	08-08-2018
field of view	90°
35mm equivalent	18mm
distance to site	1246m




reference information	
location	View 15 Proposed
date	08-08-2018
field of view	90°
35mm equivalent	18mm
distance to site	1246m




reference information	
location	View 16 Existing
date	08-08-2018
field of view	81.2°
35mm equivalent	21mm
distance to site	1183m



reference information	
location	View 16 Proposed
date	08-08-2018
field of view	81.2°
35mm equivalent	21mm
distance to site	1183m



reference information	
location	View 17 Existing
date	08-08-2018
field of view	76.1°
35mm equivalent	23mm
distance to site	4775m



reference information	
location	View 17 Proposed
date	08-08-2018
field of view	76.1°
35mm equivalent	23mm
distance to site	4775m



reference information	
location	View 18 Existing
date	08-08-2018
field of view	90°
35mm equivalent	18mm
distance to site	1629m



reference information	
location	View 18 Proposed
date	08-08-2018
field of view	90°
35mm equivalent	18mm
distance to site	1629m